

Vision Georgetown: Kick-off Public Information Session

John Elliott Theatre, Georgetown Monday, September 16, 2013





Meeting Agenda

- Opening Remarks
- Presentation
- Q&A
- Plenary Discussion
- Next Steps
- Closing Remarks







Presentation Overview

- Planning Context
- Process and Timing
- Project Team
- Current Status
- Opportunities to Participate
- Who to Contact
- Next Steps







STUDY AREA – 1,000 acres



Georgetown Urban Area is 4,700 acres

Halton Hills has a total land area of 68,700 acres





BACKGROUND



Province of Ontario Growth Plan (2006)



Region of Halton – Sustainable Halton Regional Official Plan Amendment No. 38 (Adopted 2009)



Town of Halton Hills Official Plan Amendment No. 10 (Adopted 2010)




Town of Halton Hills - Vision Georgetown





PROVINCE OF ONTARIO Growth Plan (2006)





- Allocated 130,000 people and 50,000 jobs to Halton Region between 2021 and 2031
- Requires new communities to be developed at an average density of 50 residents/jobs per hectare
- Regional and local Official Plans must conform to Growth Plan





REGION OF HALTON Sustainable Halton/ Region Official Plan Amendment (ROPA) No 38



Urban Area

Built Boundary

- Growth Allocation 20,000 people and 13,590 jobs to Halton Hills between 2021 and 2031
- Residential Component about 19,000 to Study Area along with 1,700 jobs
- Most of new jobs to be in 401 Corridor
- Moderate scale of growth to 2031
- Balance of greenfield growth to Milton (70,000), and growth through intensification to Burlington and Oakville
- Halton Hills required to conform to ROPA 38







REGION OF HALTON Servicing

Water Servicing

- New Lake-based water supply to subject lands,
 Georgetown South
- New pumping station and water main on Trafalgar Road

Wastewater Servicing

- Subject lands and Georgetown South flows to Mid-Halton WWTP
- Sewer main on Eighth Line





REGION OF HALTON Transportation

- Steeles Avenue (in progress) 2 to 4 lanes
- Ninth Line (2016) 2 to 4 lanes (10 Side Road to Steeles)
- Trafalgar Road (2018, 2019) 2 to 4 lanes (Hwy. 7 to Steeles)
- Winston Churchill Blvd. (2019) 2 to 4 lanes (2 km s. of 5 Side Road to 10 Side Road/WC Blvd. by-pass)
- Steeles Avenue (2025, 2028) 4 to 6 lanes
- 10 Side Road (2031) 2 to 4 lanes (Trafalgar Rd. to WC Blvd by-pass)
- Norval By-Pass; WC Blvd. By-pass (future EA's)





COUNCIL'S VISION

Council has expressed a desire to create a significantly different community on the subject lands than has developed in Halton Hills to date:

- More people-friendly;
- More community-oriented;
- Cleaner, greener, and more sustainable;
- More walkable, cycling-friendly, and less dependent on cars;
- More "people-gathering" places and different styles of parks;
- More compact urban design in order to encourage greater social interaction



TOWN OF HALTON HILLS Official Plan Amendment No. 10



- Identified subject lands as Future Residential Mixed Use Area to accommodate growth – 2021 to 2031
- Housing mix 46% low density, 32% medium density and 22% high density*
- Density of subject lands to be 55-60 residents and jobs/hectare

* This housing mix applies to both greenfield and intensification growth in the Town as a whole.





TOWN OF HALTON HILLS Official Plan Amendment No. 10

Objectives for the new development area:

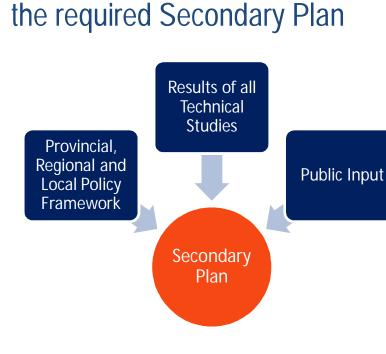
- To integrate new development into the fabric of the existing community of Georgetown
- To be developed as a complete community (compact pedestrian-friendly neighbourhoods, a mix of housing types, community facilities, commercial centres, and open spaces)
- To be developed to a high standard of urban design

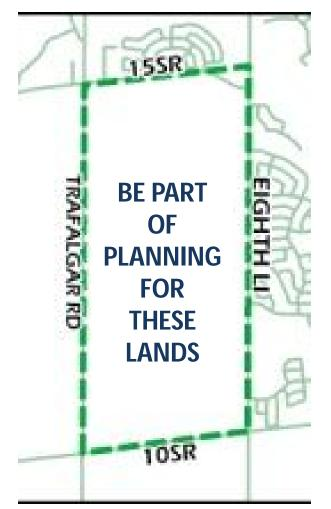




TOWN OF HALTON HILLS A Consulting Team has been Retained to Prepare Secondary Plan

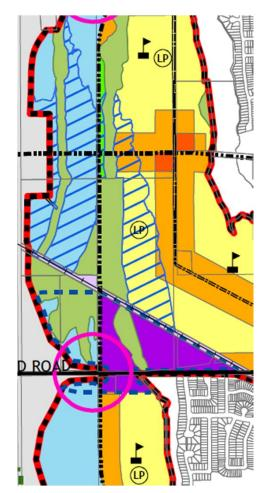
 Meridian Planning has been retained to project manage the preparation of the required Secondary Plan









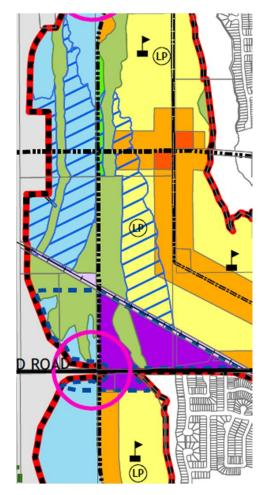


TOWN OF HALTON HILLS What is a Secondary Plan?

- Is a plan that sets out where all land uses are to be located (residential, commercial, schools, parks).
- Environmental areas are identified and protected.
- Improvements to infrastructure and road upgrades are identified.
- The design and walkability of the new community will be a key consideration.
- Public input will be invaluable.







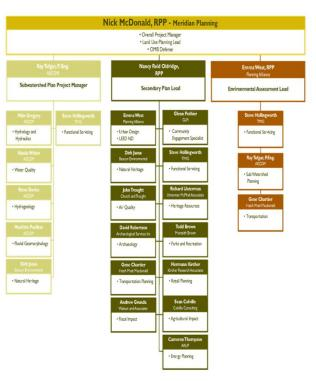
TOWN OF HALTON HILLS Integrated Planning Process

- The Study will also identify improvements to infrastructure and will proceed in accordance with Schedule B of the Municipal Class Environmental Assessment (EA) process.
- This Study will be based on an "integrated approach" as set out in Section A.2.9 of the Municipal Class Environmental Assessment.





TOWN OF HALTON HILLS Project Disciplines



- Planning and urban design
- Environmental
- Infrastructure and transportation
- Financial impact and retail needs
- Parks and facilities planning
- Agricultural impact
- Built heritage and archaeological
- Air quality





Process and Timing

Phase One

Phase Two

Phase Three

Phase Four

Phase Five

Phase Six

Project Initiation

Deliverables:

- 1. Project Charter
- 2. Detailed Work Program
- 3. Community Engagement Strategy

<u>Timing</u>: 2013 (Q2)

2A: Background Research and Community Visioning

Deliverables:

- Background Discussio Paper
- Vision and Guiding Principles
- 3. Land Use Concept

<u>Timing</u>: 2013 (Q3, Q4) 2014 (Q1)

Detailed Planning Study

Deliverables:

- Various detailed
 Planning Strategies/Plans dealing with:
 - Sustainability
 - Urban design
 - Resource management
 - Community infrastructure
 - Housing
 - Transportation
 - Fiscal Impact
 - Servicing

<u>Timing</u>: 2014

Land Use Alternatives

Deliverables:

- Land Use Alternatives Report
- 2. Commercial Location Planning

<u>Timing</u>: 2014/2015

Preferred Land Use Alternatives

Deliverables:

- 1. Preferred Land use Alternatives Report
- 2. Infrastructure Phasing and Development Phasing

<u>Timing</u>: 2015

Secondary Plan Development

Deliverables:

- 1. Draft Secondary Plan
- 2. Statutory Public Meeting
- 3. Council Adoption

Timing: 2015/2016

Ongoing Presentations to Council and the Steering Committee. Ongoing Public Engagement Activities.

2B: Subwatershed and Natural Heritage System Planning

Deliverables:

1. Subwatershed Plan including a natural Heritage System Plan

Timing: 2013 to 2016





Current Status

- Phase One (*Project Initiation*) is complete:
 - Project Charter
 - Detailed Work Program
 - Community Engagement Strategy
- Phase Two (Information Gathering and Community Visioning) has been initiated:
 - Policy Background Report (Fall 2012)
 - Visioning Workshops (Fall 2012)
 - Vision and Guiding Principles (End of 2012)
 - Land Use Concept Workshops (Early 2013)
 - Land Use Concept (Early 2013)





Community Engagement Strategy

Consultation Principles:

The Team commits to...

- Providing the information required to stimulate discussion and promote meaningful participation;
- Ensuring reasonable access for input through both formal and less structured opportunities to participate;
- Reaching out to the broader community;
- Giving consideration to all input;
- Being accountable;
- Acting with purpose;
- Promoting a cooperative and productive consultation environment;
- Encouraging, not forcing consensus; and
- Protecting the public interest.





Community Engagement Strategy

Engagement Objectives:

- To meaningfully engage and gather input ...
- To ensure that residents, landowners, community, stakeholders are made aware of the importance of the initiative ...
- To foster an environment that is conducive to substantive dialogue ...
- To inspire confidence ...
- To identify and involve community groups (e.g. youth) ...
- To present a well integrated/seamless project progression ...
- To establish and reinforce realistic expectations regarding what is feasible ...





Opportunities to Participate

Phase	Consultation Events	Timing
2	Community Information SessionCommunity Visioning WorkshopCommunity Land Use Workshop	 September 16th November 2nd Winter 2014
3	 Open House and Presentation of Detailed Planning Studies 	• 2014
4	 Events to be held to obtain input on the Draft Land Use Alternative 	• 2015
5	 Events to be held to obtain input on the Preferred Land Use Alternative 	• 2015
6	 Open House and Presentation of Draft Secondary Plan Statutory Public Meeting 	• 2016

Note: On-line surveys, newsletters and website updates will be an on-going part of the process to keep you informed.



Who to Contact

Tara Buonpensiero MCIP, RPP
Senior Planner - Policy
Town of Halton Hills
(905) 873-2601 ext 2214
tarab@haltonhills.ca

www.visiongeorgetown.ca visiongeorgetown@haltonhills.ca





Next Steps

The next key date is Saturday November 2, 2013 – Community Visioning Workshop

We look forward to seeing you there





Current Status

Some work has also been initiated to assess the 'existing conditions', dealing with:

- Natural Heritage
- Cultural Heritage
- Archaeology
- Agriculture
- Transportation and Servicing
- Parks and Recreational Facilities

Additional 'detailed planning studies' to be initiated later in the process to assess:

- Energy Conservation
- Water Conservation
- Stormwater Management
- Community Infrastructure
- Housing
- Sustainability
- Urban Design
- Air Quality
- Fiscal Impact





Question #1:

What characteristics contribute to a great neighbourhood? Please identify your top 3 priorities.

- A range of housing types
- Bicycle paths
- Encourage social interaction
- Natural areas/woodlands
- Passive parks
- Safety
- Walking paths
- Visually interesting

- Active parks
- Community centres
- Environmentally conscious (rain barrels, energy star appliances, solar panels, etc.)
- Neighbourhood schools
- Public transit
- Others?





Question #2:

What communities are you aware of that have been well-planned? What makes them so?





Question #3:

What are the positive attributes of Georgetown today – what are the strengths on which we want to build?





Question #4:

In developing this community, what do we want to avoid?





Question #5:

Complete this sentence: "I will know that this new community in Georgetown has been well-designed if..."

