

Vision Georgetown: Public Workshop

Christ the King Secondary School April 15, 2014









Agenda

- 1. Opening Remarks (5 min)
- 2. Project Update and Purpose of the Meeting (10 min)
- 3. Presentation of the Land Use Concepts (35 min)
- 4. Facilitated Workshop Session (60 min)
- Report Back (20 min)
- 6. Next Steps and Closing Remarks (10 min)









PROJECT UPDATE AND PURPOSE OF THE MEETING







Project Update

- Project was initiated in June of 2013
- Sept. 16, 2013 Public Information Session
- Nov. 2, 2013 Public Workshop on Vision and Guiding Principles
- Jan. 27, 2014 Council Endorsed the Vision and Guiding Principles, and Background Information











Building Blocks

- 1. About 19,000 people and 1,700 jobs have been allocated to the Study Area
- 2. The community will have a minimum density that is 50% higher than currently in Georgetown as a whole
- 3. We need to plan for more medium and higher density housing (as a percentage of the total new housing) than in other newer areas of Georgetown
- We need to plan for additional retail space to serve population growth from 2021 to 2031, most of which will be on the Vision Georgetown lands
- 5. Trafalgar Road, 10 Side Road, the 8th Line and the 15 Side Road will be upgraded and will look very different than they do today

MERIDIAN DA

6



Building Blocks

- There will be multiple connections between the 8th Line and Trafalgar Road to provide access into and out of the community
- 7. The community will be on full water (lake-based) and wastewater services
- 8. A Regional Natural Heritage System must be protected the extent and delineation will be confirmed through the subwatershed planning process
- 9. A range of parkettes, neighbourhood parks, and community and town-wide parks are required to be provided for new residents
- 10. Schools, libraries, community centres, and other recreational facilities are also required to meet the needs of residents
- 11. All new development is required to be planned with transit in mind









Vision and Guiding Principles

Vision and Guiding Principles are based on the important input received from stakeholders and the broader community:

Vision - To Be the New Community of Choice

"The Vision Georgetown community is an inspiring new urban community; distinctive in the way it looks and functions, fostering healthy lifestyles, neighbourliness, economic prosperity, and local pride. It is a resilient, sustainable, complete, and compact community, with a thriving natural heritage system. It feels like a small Town and is physically connected to the broader community of Georgetown and the Town of Halton Hills. It honours the rich heritage of the Town, emphasizes people, and provides choices for day-to-day living. Overall, the Vision Georgetown community is an exceptional, forward thinking, and innovative model for new community development."





Vision and Guiding Principles

Guiding Principles

- To design a community that is connected internally and integrated with the rest of Georgetown, and other surrounding communities, through a network of roads, paths and trails.
- To provide wide range of residential, commercial, and institutional uses, in a manner that reduces the need for an automobile to meet the daily needs of life.
- To protect existing topographical and natural heritage features and areas, and their associated ecological functions, and identify a linked natural heritage and open space system.
- To create distinct neighbourhoods that feature community focal points and bring people and activities together.
- To provide a range and mix of housing that is available to all ages, abilities, incomes and household sizes.









Vision and Guiding Principles

Guiding Principles

- To provide adequate retail and service commercial development in a timely manner through various commercial areas, which are designed for people and pedestrians.
- To encourage a high standard of design that reflects existing small town character, creates a sense of place, and contributes to civic pride.
- To ensure convenient access to a range of types and sizes of parks and public spaces, which provide opportunities for recreation, neighbourliness, community events, and cultural activities.
- To provide a range of accessible community facilities in a timely manner and to colocate these facilities where possible.
- 10. To establish a transportation system that safely and efficiently accommodates different forms of travel (including automobiles, walking, and cycling) and plans for future public transit.









Vision and Guiding Principles

Guiding Principles

- 11. To provide opportunities for local economic development in a manner that fosters competitiveness and a prosperous business environment.
- 12. To ensure new infrastructure is developed in a manner that minimizes social and environmental impacts, and considers long-term maintenance, operational, and financial requirements.
- 13. To apply sustainable development practices and encourage innovation, in order to maximize resource and energy conservation.
- 14. To conserve key cultural and built heritage resources as a vital link to our rich history.









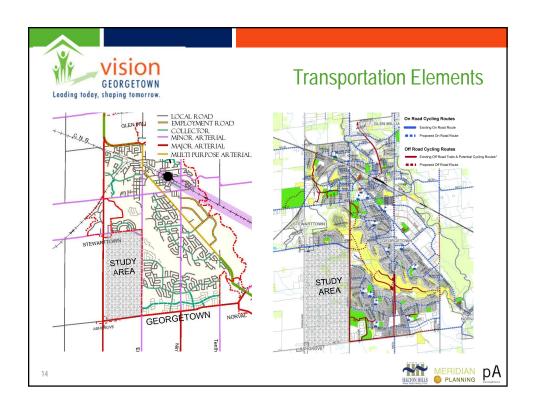
PRESENTATION OF THE LAND USE **CONCEPTS**













Population, Density + Housing Unit Mix

- Population Target: 19,000 people
- Employment Target: 1,700 jobs
- Minimum Density Target: 55 60 people and jobs/hectare
- **Housing Unit Mix:**
 - 62% low density residential units
 - 21% medium density residential units
 - 17% high density residential units
- There is flexibility in the mix, provided the targets are met









Low Density Residential

- Includes:
 - single detached dwellings;
 - semi-detached dwellings;
 - duplex dwellings;
 - secondary suits
- Maximum height: 3 storeys
- Range of frontages

Low Density Residential






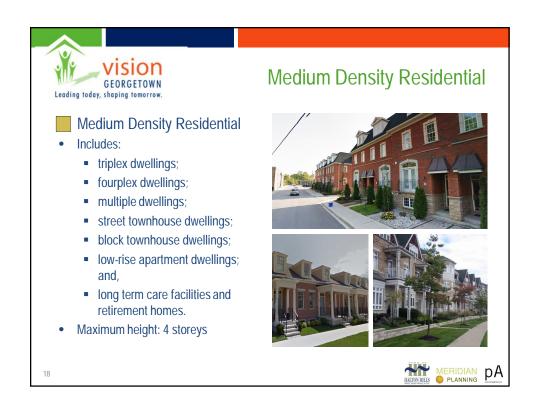












9



High Density Residential

- Includes:
 - multiple townhouse dwellings;
 - apartment dwellings; and,
 - long term care facilities and retirement homes.
- Maximum height: 4 storeys (OP permits 8 storeys)

High Density Residential













Main Street

- Includes:
 - Retail at grade
 - Office
 - Institutional
 - Residential on upper storeys
- Maximum height: 2 3 storeys




















11







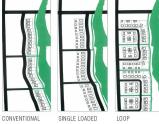




Interfaces /Transitions Between Land Uses

- All concepts include areas where future residential areas will interface with natural features
- Transition between commercial and high density residential to low density residential





MERIDIAN PA



Servicing and Stormwater Management

- **Stormwater Management** facilities have been generally located; facility sizes are still to be determined
- The team will be exploring traditional and alternative technologies, including Low Impact Development (LIDs)/ green infrastructure – using **CVC** guidelines















Concepts

- Developed three preliminary concepts
- Represent three ways that land uses can be assembled
- We will not be selecting one concept (although this is possible)
- We are not recommending one concept over another at this point in the process
- We will evaluate all concepts and select elements from each to develop a preferred concept
- Other elements may be identified as well









In Each Plan...

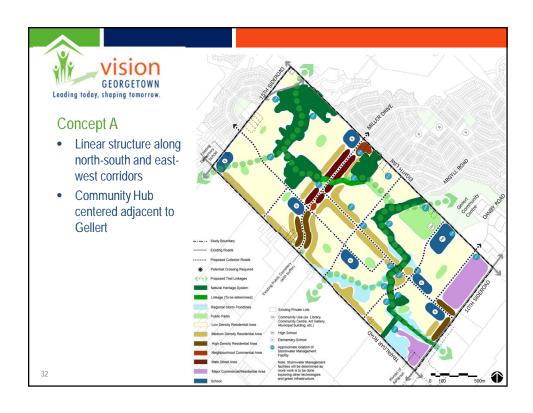
- Natural Heritage System
- 7 schools
- 18 24 ha parkland
- Minimum 3 connections to Trafalgar and 8th Line
- Need various types of retail
 - Main Street
 - Neighbourhood Commercial
 - Major Commercial/Residential



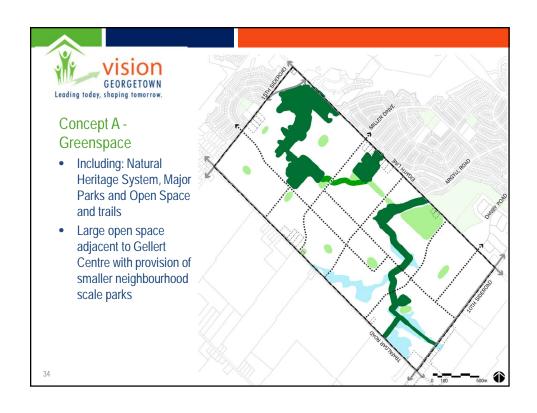


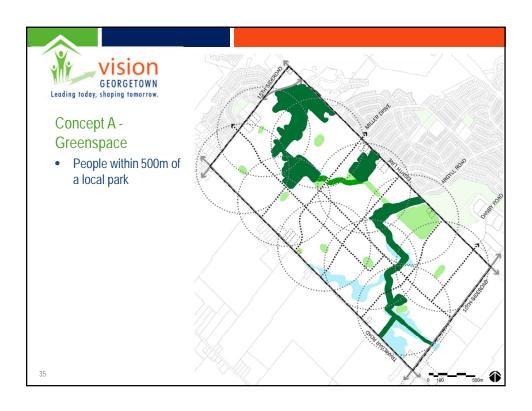


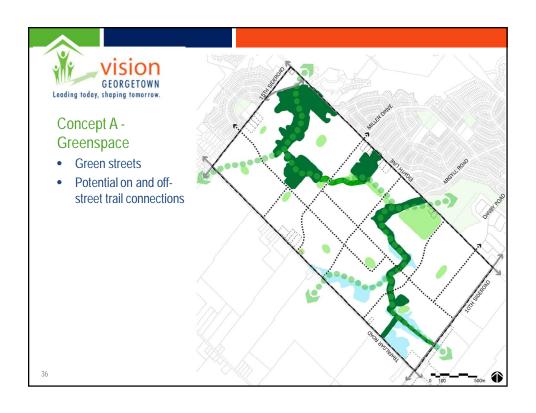


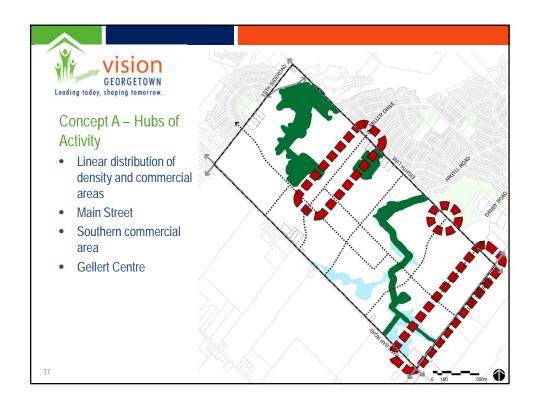






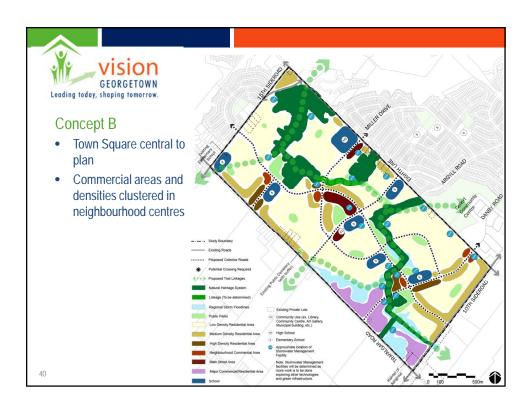


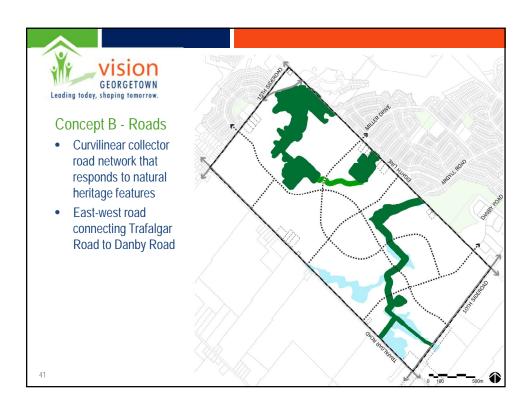


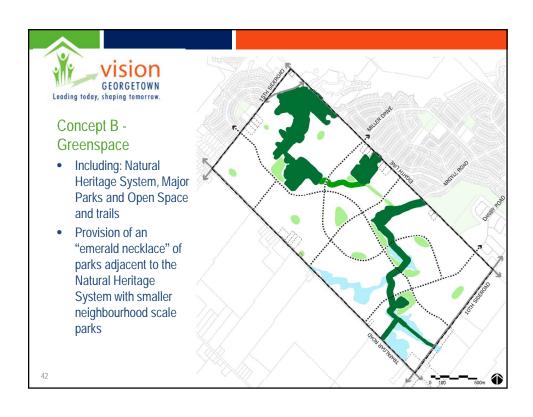


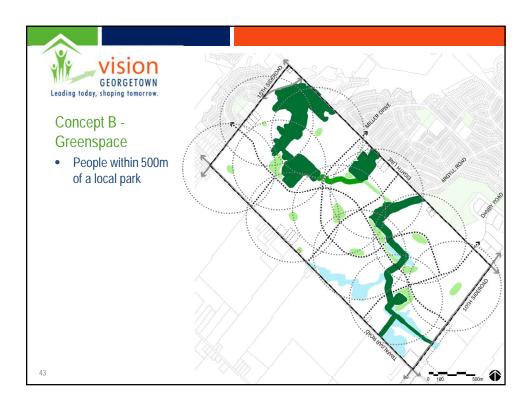


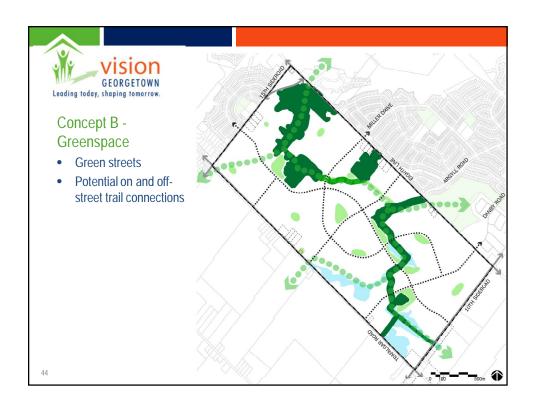


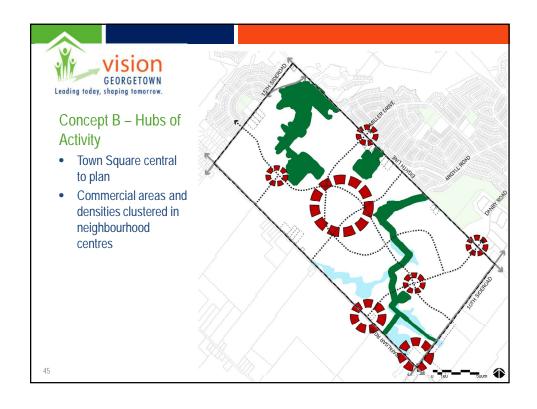




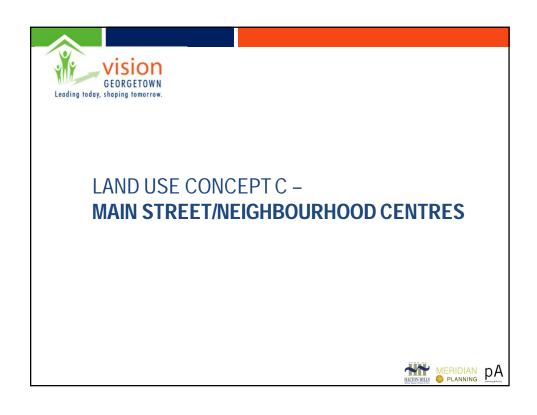




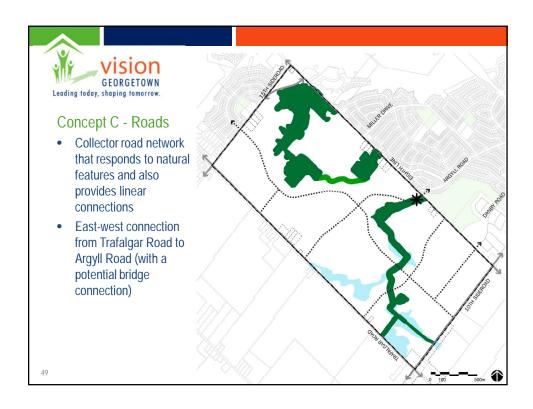


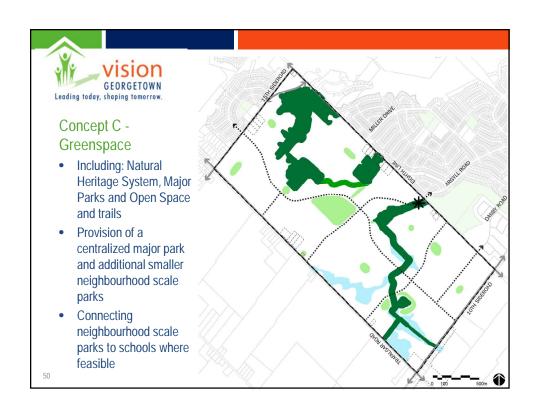


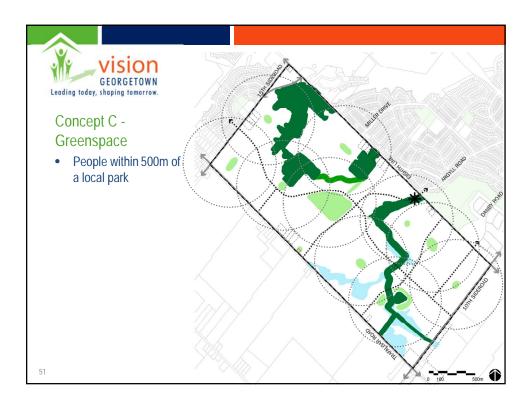


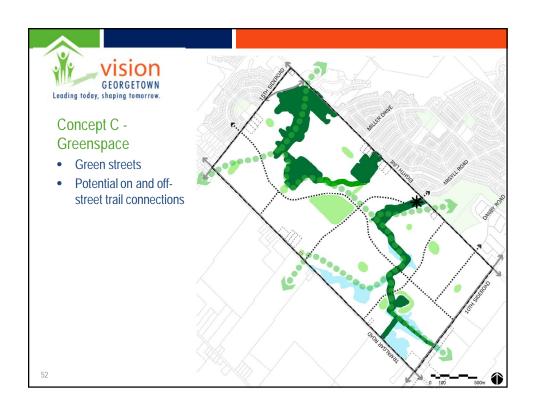


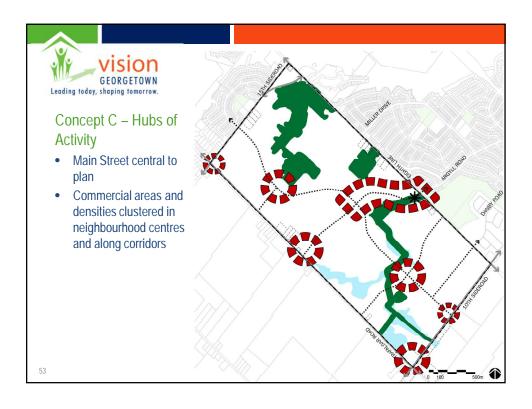




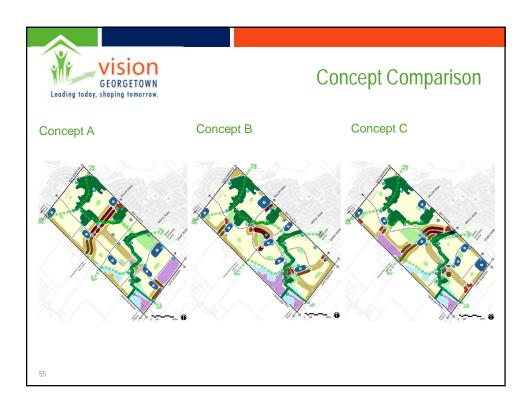


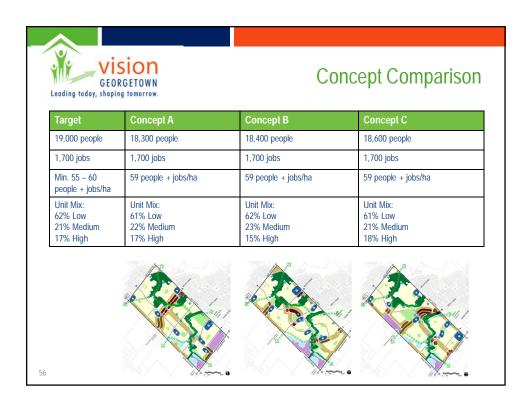














Concepts

- Developed three preliminary concepts
- Represent three ways that land uses can be assembled
- We will not be selecting one concept (although this is possible)
- We are not recommending one concept over another at this point in the process
- We will evaluate all concepts and select elements from each to develop a preferred concept
- Other elements may be identified as well









FACILITATED WORKSHOP SESSION









Facilitated Workshop Session

- Over the next hour, each table will spend 5 10 minutes going through 6 themes discussing which concept is their preference for each theme, what they like, and what they would change.
- Themes:
 - 1. Collector Roads
 - 2. Parks
 - Connectivity
- 4. Major Commercial
- 5. Activity Hubs
- 6. Location of Density
- After the first hour, each group will be asked to take 2 minutes to report back to the group to list which concept they preferred for each theme. If there was a modification to this preferred concept in a theme, please briefly make note of that.









REPORT BACK









NEXT STEPS









Next Steps

- Receive input from residents and community groups until May 9
- Review and analysis of all public input from workshop, consultation kits, etc.
- Selection of Preferred Land Use Concept
- Report to Council June 2014
- Phase 3 Detailed Planning Study
 - Energy/Water Conservation
 - Sustainable Neighbourhood Design
 - Heritage Conservation
 - Community Infrastructure (Parks/Public Facilities)
- Transportation
- Functional Servicing
- Subwatershed Impact Assessment

Phase 4 – Development of Land Use Alternatives



